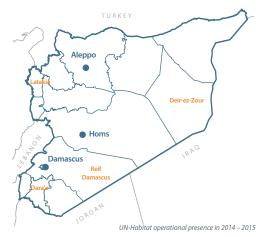
COUNTRY PROFILE

Syria









URBAN FACTS

Urbanisation has increased from 51% in 2010, to 76% by the end of 2014.

- 40% of IDPs in Syria are being hosted in cities, some 3.2 million people
- Aleppo, Lattakia, Tartous and several cities in Reif Damascus are the main IDP hosting cities in Syria
- Around 35% of urban schools are not operating due to damage or to occupation
- More than 50% of hospitals in cities are not operational
- Around 760,000 housing units in Syrian cities were damaged
- Historic and traditional urban centres were massively destroyed (Aleppo, Homs, Deir ez-Zor, Dara'a, Douma, and Daraya)

#WHAT WILL IT TAKE TO SUPPORT PEACE IN SYRIA

As the Syria conflict enters its fifth year, the "What does it take to end the crisis?" campaign is gaining momentum. The hash tag #WhatDoesItTake has already been tweeted 26,000 times and the campaign has the potential to reach 60 million people.

The campaign, however, is born out of their lives and communities? frustration. Frustration with the human cost of the Syrian conflict. Frustration with the In fact, we do not need to wait for peace fact that humanitarian assistance was never in Syria. We can start now to promote meant to be a solution.

Everyone agrees, the solution to the Syria crisis is political. As such, the current stalemate can continue for many years. Or, the situation can change overnight. The question is, if Syria crisis ends tomorrow, is the international community ready to Many cities and neighbourhoods have been support peace in Syria?

If it comes, peace in Syria will be a "patchwork peace". In some areas, the fighting will continue. In others, people will start returning, rebuilding their homes, looking for jobs, wanting to send their children to school.

Many people will return to cities, believing that security will be better and that health care, schools and job opportunities will be more accessible. Do we know which cities and which neighbourhoods are more likely protect the investments that have been to support returns? How will we address made. the complicated issue of land and property rights? In addition to physical reconstruction, The message is clear: after four years of what will we do to help rebuild divided conflict, we need a new approach to peace societies?

in cities. Are we engaging with business conflict.

leaders to understand the opportunities and challenges from their perspective? Do we have a prioritised plan for the critical infrastructure investments necessary to support economic recovery? How will we create the kinds of jobs that can convince youth to stop fighting and begin rebuilding

stabilization and recovery.

The reality is that Syria today is a patchwork. True, some areas are devastated and will require massive investment to re-build. But there are many others where small investments can make a huge difference. free from conflict for more than a year. These areas require a different approach – one with a stabilization, recovery and even peacebuilding agenda.

For the past 18 months, UN-Habitat has been experimenting with just this kind of approach, through pilot projects in Aleppo, Homs and Rural Damascus. The results have been encouraging. Syrians are eager to be consulted on their priorities. They contribute their own time and money to initiatives that support their coping strategies. And they

in Syria, one that begins with Syrians themselves. While local initiatives will not If it comes, peace in Syria will bring a surge bring peace in Syria, they can help create of private investment, again much of it practical local alternatives to continued

^{*} the information in this fact box is UN-Habitat assessments supported from various resources

UN-HABITAT'S "NEIGHBOURHOOD APPROACH"

UN-Habitat's Syria programme is being built upon a "Neighbourhood Approach". This approach is illustrated using the example of Salah Ad-Deen on page 3 and 4. The four components are described below.

First, City Profiles provide an overview of the impact of the crisis on the city as a whole. They help identify the neighbourhoods where humanitarian needs are concentrated, but also areas where recovery is possible. Community-based approaches help identify the most vulnerable households.

Second, UN-Habitat uses a system of block grants to implement projects that respond directly to priorities identified by communities and local authorities. Key sectors include shelter, water supply, sanitation, solid waste, local economic recovery and community infrastructure.

Third, the Neighbourhood Approach provides capacity-building support to communities and local authorities. Specific areas include project management, community audit of NGO-implemented projects, recovery planning, local economic development and skills training with a specific focus on youth.

Finally, the approach aims to link communities and local authorities to other organizations to address priorities that are outside UN-Habitat's mandate or expertise. The neighbourhood plan is shared with other actors who may be in a position to support the community.



Deir Ez-Zour Ali Bek neighbourhood 2014

URBAN FUNCTIONALITY IN THE OLD CITY OF HOMS

Following the agreement on the Old City of Homs in May 2014, UN-Habitat conducted an **«urban functionality»** analysis at the neighbourhood level in different sectors. Examples from accessibilty, water, sanitation and electricity are illustrated here.

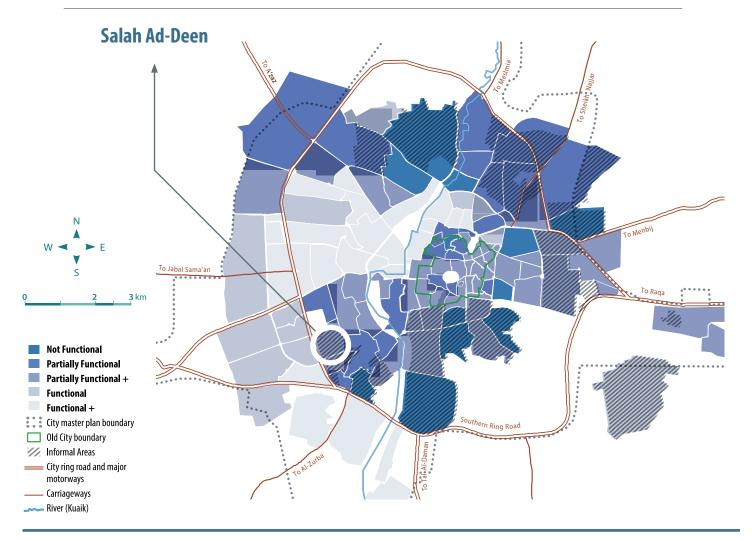
Three categories were used.«Not functional» means that the sector or service has suffered severe damage and is not operational. «Partially functional» means that the sector or service may have suffered damage in specific areas of the neighbourhood, while other areas may be less damaged or receiving some limited service. «Affected functionality» means

that the sector or service has not been significantly damaged, but is coping with the strain due to an influx of IDPs.

More generally, UN-Habitat is also applying the concept of **«urban functionality»** as an aggregate indicator of the quality of life in neighbourhoods. When applied at the neighbourhood level, urban functionality is determined by assessing conditions in four key areas: housing, infrastructure, services and local markets.

In 2015, UN-Habitat will be reviewing the concept of urban functionality to further improve the targeting of humanitarian and recovery interventions.

NEIGHBOURHOOD APPROACH SALAH AD-DEEN ALEPPO



1 City Profile

Analysing displacement, damage and services, the neighbourhood of Salah ad Deen was prioritized.

2 Neighbourhood Profile

Provided more granular analysis of humanitarian and recovery needs, as well as existing coping mechanisms.

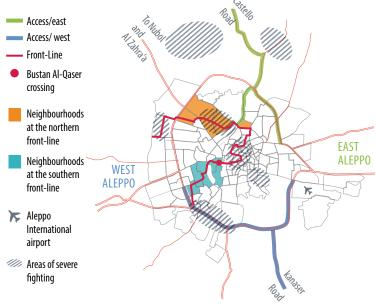
3 Community Action Plan

A series of meetings were held with different stakeholders, including women, to identify and agree on priorities.

4 Priority projects

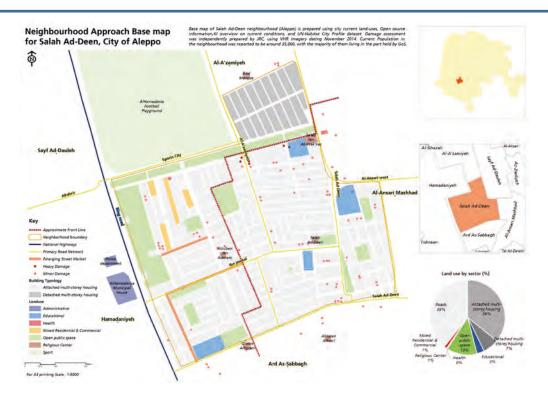
included clearing the only entrance to the neighbourhood, improving water supply, and house repair for vulnerable families.





Graph 1: Access Overview









People prioritizing their needs during a community meeting



4



Before and After Photos of shelter rehabilitation in Salah Ad-Deen, Aleppo





Before and After Photos of work to enhance the entrance of the residential area in Salah Ad-Deen neighbourhood in Aleppo



2014 Achievements

Rapid City Profiles

Five Rapid City Profiles (RCP) were developed during 2014 for Homs, Aleppo, Dara>a Latakia and Deir-ez-Zour analysing the impacts of the crisis on each city. RCPs provide a comprehensive analysis of displacement trends, housing, water supply, sanitation, road networks, electricity, health, education, food security, mobility. RCPs highlight «hotspots» where the population vulnerability is acute. By overlaying information on population, damage, and sectoral issues, the profiles provide useful insights into how people in different neighbourhoods are coping with the crisis. This in turn helps humanitarian and recovery actors to prioritise their response.

Shelter Support and Needs Assessment


Based on the findings of the City Profiles, a more in-depth neighbourhood level shelter needs assessment was conducted in Al Tal, Maraba and Ashrafyat Sahnaya in Rural Damascus as well as in Salah AdDeen neighbourhood of Aleppo. Based on the assessment in Aleppo, UN-Habitat piloted an IDP-host families shelter support programme which responded to priority needs including minor repairs, rent support and provision of simple household equipment.

Community Initiatives

UN-Habitat has implemented community level projects to support infrastructure and basic services in Aleppo. Two pilot projects were implemented benefiting 8.000 IDPs and host community members. In cooperation with a national NGO (Al Taalof). Consultation meetings were organised with the community to identify and agree on immediate priorities. The scope of the implemented works was to improve accessibility to safe drinking and domestic water through the construction of a storage tank, provide safer sanitation in the local school and to improve mobility and access by rehabilitating the only remaining entrance which was severely affected by conflict-related damage.

Emergency Urban Information System

web-based urban information management system has been established to track the changing impact of the crisis. The database structure is designed to capture information on changes in the demography, shelter, infrastructure, public services, markets and prices, and active assistance. The resulting information is mapped to support the prioritisation of interventions by humanitarian and recovery actors. Furthermore, two information management units were established within IDPs hosting community cities (Latakia and Ma>raba in Rif Damascus) and staff has received training on operating and managing the system. A national training



Cover of Reif Damascus Shelter Profile



Shelter needs assessment

UN-Habitat SyriaPriorities for 2015

New City Profiles

With support from the Swiss State Secretariat for Migration, Swiss Agency for Development and Cooperation and the EU, 25 new and updated Rapid City Profiles will be produced during 2015. The new City Profiles will cover both primary and secondary cities from different Syrian governorates including Aleppo, Homs, Dara'a, Idleb, Hama, Ar-Raqqa, Deir-ez-Zour, Al Hasakeh and Rural Damascus. The new profiles are being produced in consultation with the different humanitarian sectors and will identify humanitarian and recovery priorities at the neighbourhood level.

Support to Water, Sanitation and Hygiene, and Solid Waste Management

Since late 2014 and supported by UNICEF. the Swiss State Secretariat for Migration and BMZ, UN-Habitat has expanded its cooperation in the WASH sector to provide technical support on Water, Sanitation, and Solid Waste Management to Syrian cities. The projects focus on three areas (i) producing more detailed GIS-based information on the status of urban WASH assets - water, wastewater, treatment plants, landfills and transfer stations; (ii) quick impact community projects to address local priorities; (iii) health and hygiene awareness and neighbourhood clean-up campaigns. The projects are being implemented in Aleppo, Homs and Rural Damascus.

Shelter Response

In 2015, UN-Habitat is increasing its engagement in the shelter sector. City-wide and neighbourhood shelter assessment will be conducted as a part of the City Profiling process. Additionally, more detailed assessments will be also done at a neighbourhood level to identify the most appropriate forms of shelter support in different neighbourhoods.

Moreover, it will include a capacity assessment of local shelter actors and will mobilise the private sector to become more engaged in shelter activities in order to boost the local economy. Based on the findings of the shelter needs assessment, mobile teams will implement the rehabilitation works including weatherproofing,

partitions, services maintenance, building maintenance, feasibility studies for more significant rehabilitation works, provision of advice and training for collective centre management and prepare and oversee agreements between landlords and tenants that provide for security of tenure to vulnerable families. Support to host families will be provided through conditional cash support on a pilot basis.

State of Syrian Cities Report

UN-Habitat, in collaboration with national experts and institutions, will build on the City and Neighbourhood Profiles to produce a detailed analysis of the impact of the crisis on Syrian cities.

Recovery oriented, the report will examine key issues such as urban economy, housing, land and property issues, energy and water supply.



Remaining population in damaged neighbourhoods suffering from lack of drinking water (Al Midan area east of Al Mahatta neighbourhood, Homs 2013)




A family crosses a street piled with garbage in Aleppo, Syria





Cover of Aleppo City Profile

4Ws map of Homs







The damaged Suspension Bridge Deir Ez-Zour

Country Profile Syria

Copyright © United Nations Human Settlements Programme (UN-Habitat) 2016

All rights reserved

United Nations Human Settlements Programme (UN-Habitat)

P.O. Box 30030 00100 Nairobi GPO KENYA

Tel: 254-020-7623120 (Central Office)

www.unhabitat.org

DISCLAIMER

The designations employed and the presentation of material in this publication do not imply the expression of any opinion whatsoever on the part of the secretariat of the United Nations concerning the legal status of any county, territory, city or area or its authorities, or concerning the delimitation of its frontiers or boundaries regarding its economic system or degree of development. Excerpts may be reproduced without authorization, on condition that the source is indicated. Views expressed in this publication do not necessarily reflect those of the United Nations Human Settlements Programme, the United Nations and its member states.

Cover photos © UN-Habitat

UN-Habitat Syria Office West Villas, Mezzah, Al Ghazawi Street, Building Next to the Danish Embassy, Damascus Syria

Tel Number: 011-6123070 Fax Number: 011-6123075 info.syria@unhabitat.org



www.unhabitat.org/Syria

